CHESHAM BOIS SPEED DATA

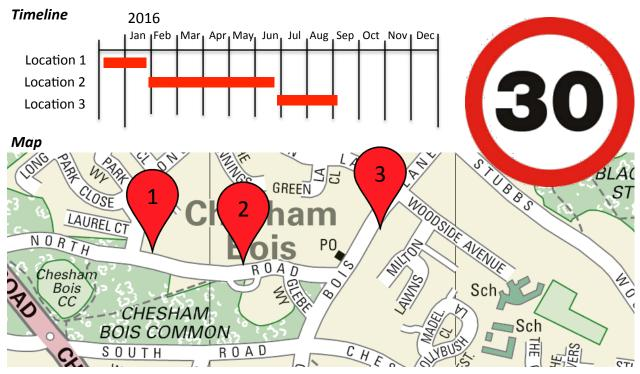
Summary

Chesham Bois Parish Council is committed to maintaining road safety for all users and invested in a speed monitoring sign to make drivers aware of the speed they are travelling at.

The sign has been in use since January 2016 in North Road and Bois Lane and a summary of the data is presented below for your information.

Whilst the majority of drivers observe the speed 30 mph speed limit a minority do not.

This data has been passed to the police and they will be conducting an enforcement programme during the coming months

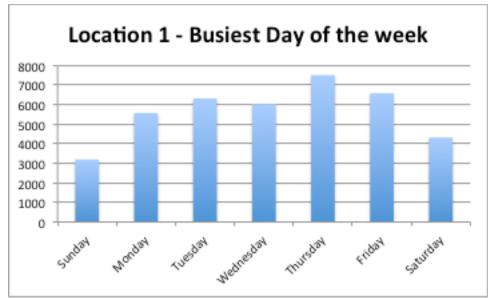


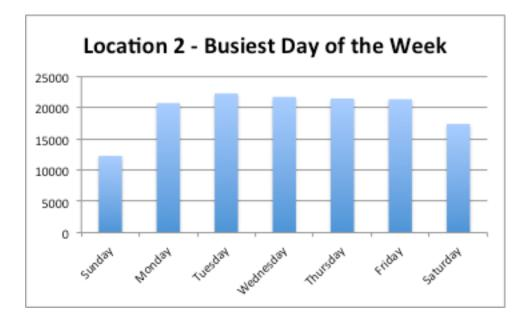
Statistics

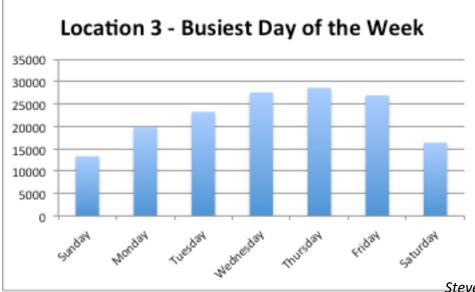
Statistic	North Road East	North Road West 2	Bois Lane South
Total Movements during period	39,455	136,988	155,771
Days present at location	44	131	65
Percentage of movements over 29mph	31%	23%	13%
Percentage of movements over 34mph	7%	5%	2%
Max Speed	68 mph	68 mph	68 mph
Busiest Time of Day	7-9 am	7-9 am	8-10 am
Average number of movements/day	896	1045	2396
Time most likely to speed*	1-5 pm	8 am & 3-6 pm	7-8 am & 6-7pm

* See appendix 4 for details



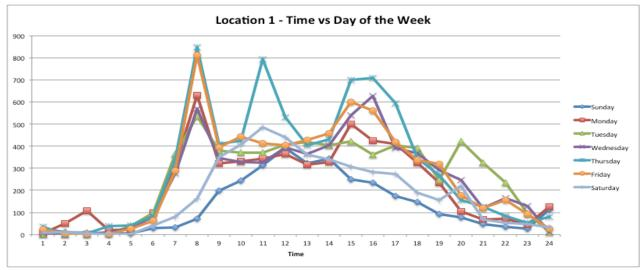


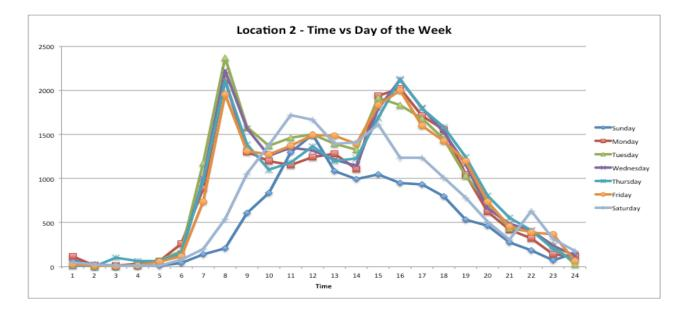


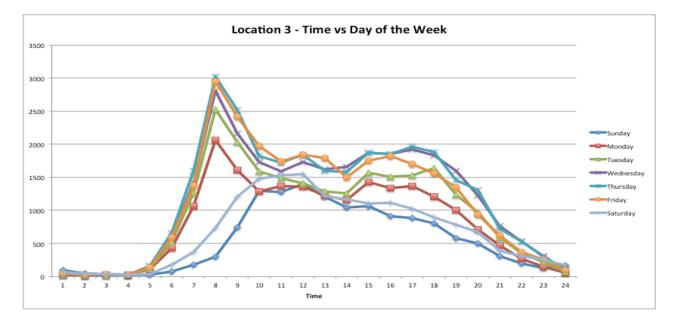


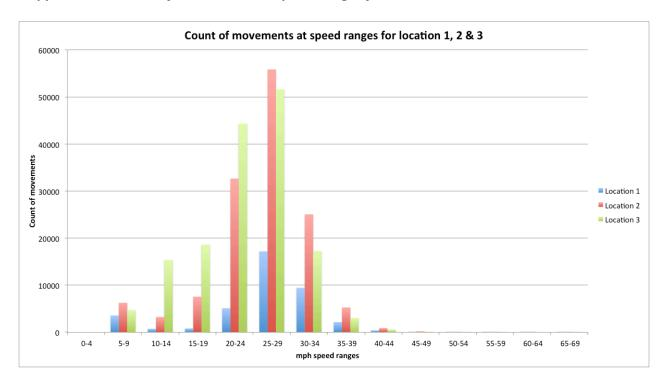
Steve Cyster – Oct 21st 2016

Appendix 2 – Time vs. day of the week









Appendix 3 – Count of movements at speed ranges for each location



